Depositional Environment of the Devonian Quartz Sandstones in the Bāle Sand Pits

Daiga Blāķe¹, Kristīne Tovmasjana², Ģirts Stinkulis³, ^{1;3}University of Latvia, ²UNESCO

Abstract. This paper summarises data about the depositional environment of Devonian quartz sandstones in Latvia and discusses new fieldwork data from Bāle 1 and Bāle 2 sand pits. The commercial bed in these sand pits is composed of fine to gravel size grained white and pale gray sandstones with mud clasts and quartz pebbles in places.

Studies in Bāle sand pit sectors 1 and 2 suggest the deposition of sediments in details channel and sand bars, with the scarce influence of tidal processes on sedimentation.

Keywords: Sietiņi Formation, Latvia, deltaic sedimentary environment.

I. INTRODUCTION

Devonian quartz sands are one of the most valuable local mineral resources, which can be used for glass, glass fiber, casting sand and other production. Unfortunately it hasn't been acquired in the most effective way in the last years. Devonian quartz sands in Latvia are represented by the Middle Devonian Gauja Regional Stage (RS) deposits. There have been several large-scale studies dealing with the composition, structure and sedimentary environment of the Middle Devonian Gauja RS quartz sand deposits. The most detailed of them are studies by V. Kuršs [1;2] and Pontén, Plink-Björklund [3;4]. Most recent studies by A. Pontén and P. Plink-Björklund [3;4] suggest that these quartz sands accumulated in the tide-influenced delta plain, are different from delta front and shallow sea environment as it was assumed before by V. Kuršs [1;2]. The aim of this paper is to interpret the depositional environment of the Devonian quartz sandstones in Bale sand pits according to fieldwork data and to summarize the results of previous studies. It is important to note that the Devonian sandy deposits traditionally have been called poorly consolidated sandstones in sedimentological literature [1;2], but attributed to sands in mineral deposit research [5]. Therefore in this paper the deposits are called either sands or sandstones according to the context,

II. DISTRIBUTION AND COMPOSITION OF THE DEVONIAN QUARTZ SAND DEPOSITS IN LATVIA

Red and yellow colored Devonian sandstones, which occur frequently in outcrops along rivers in N and NE Latvia, are not suitable for exploitation with the exception for use as a source for drinking water due to a high amount of iron compounds and other harmful admixtures. This is the reason why only white or pale gray sandstones with small amount of coloring iron oxides are possibly of good economic value and can be used for glass production. Devonian white and pale gray quartz sands are present only in a specific part of the stratigraphic succession, which corresponds to the Middle and Upper Devonian boundary deposits including the Gauja and the Amata

RS. Practical value of the Amata RS quartz sands is not significant, but these deposits have been exploited historically in the 17th and 18th Century near Kuldīga [5].

Deposits of the Gauja RS in the north-eastern Latvia (along the Riga-Pskov fault zone) have been divided into two formations (Fm): the lower part is the Sietiņi Fm (Fig.1; Fig. 2) consisting mostly of fine to coarse-grained white sandstones, and the upper clayey part is the Lode Fm composed of siltstones, claystones and very fine-grained red sandstones [1]. The Sietiņi Fm is composed of relatively coarse-grained sandstone in places rich in gravel and even quartz pebbles, up to 3 cm large. These quartzose sandstones clearly differ from their age-equivalent yellow and reddish sandstones of the lower part of the Gauja Fm by light grey colour and high maturity [6]. Difference in lithology, fossils, clay mineralogy and composition of the heavy mineral fraction is the reason why the Gauja RS has been divided in the Lode and Sietiņi formations in the north-eastern Latvia [7].

Quartz sands (quartzose sandstones) of good economic value in Latvia are present in the Middle Devonian Gauja RS Sietiņi Formation (Fm) which is located in the northern and north-eastern Latvia. Smaller amount of quartz sands are present also in the Jurassic alluvial deposits, which are distributed in the western Latvia [5]. As this paper is focused on the quartz sands with economic value present in the Devonian deposits, further the distribution and composition of only Sietiņi Fm will be discussed.

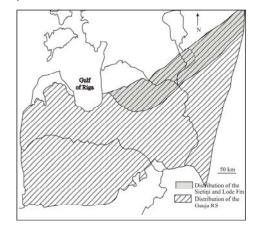


Fig. 1. Scheme of distribution of the Middle Devonian Gauja Regional Stage and Sietiņi Formation [3].

S	ц	Regional Stage	LITHOSTRATIGRAPHIC UNITS													
SERIES	STAGE]	NE, SW ESTONIA					SE ESTONIA			N, E, C LATVIA W LATVIA		LITHUANIA		
D_3	FRAS- NIAN	AMATA						Τ		AMATA Fm			ŠVENTOЛ			
MIDDLE DEVONIAN	GIVETIAN	GAUJA							{	GAUJA Fn	n	LODE Fm SIETINI Fm	GAUJA Fm	Fm		
		BURTNIEKI							5		BUTKŪNAI Fm					
		ARUKÜLA								AR	KUKLJAI Fm					
	EIFELIAN			KERNAV				R	NAV	/É Fm			KERNAVĖ Fm			
		NARVA		LEIVU Fm VADJA Fm							NARVA Fm			LEDAI Fm		
		PÄRNU						SI	ÄRNU Fm MEHIKOORMA			ÄRNU Fm RËZEKNE	PÄRNU Fm	PÄRNU Fm RĒZEKNE		

Fig. 2. Location of the Gauja Formation and Sietiņi Formation in the stratigraphic chart in the Baltic States [8].

The mineral composition of sandy and clayey deposits of the Gauja RS varies from west to east and has been used as another criterion to divide the Sietini and Lode formations in north-eastern Latvia. The light fraction of sandstones in the western and central part of the Baltic States (Gauja Formation) is predominated by quartz, but the content of feldspars, which are medium resistant in weathering processes, is also quite high (up to 10-15% of total mass). Micas occur too. Heavy fraction consists of zircon, tourmaline and staurolite together with minerals medium resistant to chemical weathering garnets and apatite. In the north-eastern Latvia and further to the east the sandstones contain a highly mature mineral assemblage - quartz with a slight admixture of feldspars and micas in the light fraction, and mostly zircon, tourmaline and staurolite in the heavy fraction [1]. Chemical analyses of quartz sands have been performed during geological exploration works, and results of these analyses have been published [5]. The average content of quartz in sandstones is 77-92.5%. These highly mature light gray and white sandstones are present in the Sietini Fm and as they usually are weekly to medium cemented can be used as guartz sands and have been extracted in sand pits. The quartz sands of the Sietiņi Fm were exploited in Bāle deposit, sector 1, Straupnieki deposit, and currently are mined in Bale deposit, sector 2. In general up to 97% of the total mass of the Devonian quartz sand consists of SiO₂ and admixture of Fe₂O₃ reaches 0.16-0.17% (Table 1; [5]). According to previous studies, using enrichment of quartz sands, 98% of SiO₂ can be reached and the amount of Fe₂O₃ can be reduced till 0.03% [1]. V. Kuršs [2] suggests that the highly mature quartzose sandstones of the Sietiņi Fm are composed of clastic material transported from the source area (eastern part of the Baltic Shield) where chemical weathering crust developed during the Devonian Period.

 TABLE I

 COMPOSITION OF QUARTZ SANDS OF THE SIETIŅI FORMATION [5]

		ontent of ma ctions, mass		Chemical composition, mass %					
Sand pit	>0.5 mm	0.5- 0,1mm	<0.1 mm	SiO ₂	Al_2O_3	Fe ₂ O ₃	TiO ₂		
Bāle	5.6	88.9	5.5	99.66	0.73	0.19	0.07		
Bērziņi	6.5	86.9	7.8	98.07	0.59	0.17	0.14		
Cīruļi	11.5	80.7	7.8	97.24	1.07	0.31	-		

III. MATERIALS AND METHODS

During this study data from literature and field work data about the composition and depositional environment of the Sietiņi Fm have been summarized.

In order to precise the composition and depositional environment of the quartz sandstone deposits the field studies were made in the Bāle sand pit sectors 1 and 2 (Fig. 3). Sector 1 of the Bāle sand pit has been already closed down for years and flooded, but sector 2 is still under exploitation being used only in the last 10 years.

Eight outcrop walls representing Sietiņi Fm in the Bāle sand pit sector 1 were studied. Sedimentological log with detailed information about the grain-size and sedimentary structures of the quartz sands was made for each of these outcropping pit walls. Vertical logs were created according to the principles of sedimentological research – each depositional serie in the section was documented in the field and series with similar origin and structure were described as different packages.

Data about the grain size of the deposits were obtained from previous researches in the Bāle sand pits [1;2;5], but during geological logging in the field it has been evaluated approximately.

In the Bāle sand pit sector 2 one outcropping wall was documented (Fig.3). Sedimentological logs weren't made for this wall.

The interpretation of the sedimentary environment was done using the new data from the field work in July 2012, as well as thedata from the previous studies and literature.

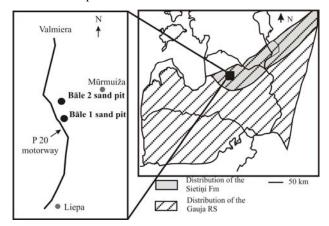


Fig. 3. Location of the Bale quartz sand pit sectors 1 and 2.

IV. RESULTS AND DISCUSSION

A. Results of field studies of the Middle Devonian quartz sand deposits in Latvia

The geological structure of the Devonian quartz sand beds in Latvia is relatively simple. Quartz sand units within the Sietiņi Fm usually are 10-15 meters thick (but can vary between 8-25 meters) laterally continuous sand bodies with parallel lamination and various kinds of cross-stratification. The thickness of individual cross-beds usually varies from 0.2 to 1 m. Sandstone is mostly fine to medium grained and in places with a significant amount of clay fractions. Coarse-grained sand and gravel to pebble size quartz particles and clay clasts of various sizes are widespread in these deposits as well.

Composition and sedimentary structures of quartz sands in the Bāle sand pit sector 1 and sector 2 are studied in details and described further.

<u>Bāle sand pit sector 1</u>

Composition of the deposits of the Sietini Fm in the Bāle 1 sand pit varies from fine-grained to coarse-grained weakly cemented white to pale gray sandstones, in places with gravel size interlayers and quartz pebbles up to 3 cm in diameter.

Composition and sedimentary structures are analyzed in 8 outcropping walls (Fig.4).

Package 1 (approximately two meters up from the water level) is composed of poorly sorted material. Although particle size mostly varies from fine to medium grained sand, clastic material in the wall No 5 is poorly sorted, fine-grained sand to gravel (Fig. 5). Trough cross-beds dominate there and in lots of places the primary structure of deposits has been deformed. The thickness of individual cross-beds varies from 0.2 to 0.6 m. This lower package is not present in all studied walls.

Package 1a is the upper part of package 1 represented by coarse to medium-grained planar-stratified and low angle cross-

stratified sandstone. The thickness of individual cross beds varies from 0.25 to 1 m. Overturned cross-stratification is common in this package of deposits.

Interpretation

Mostly planar cross-stratified beds suggest deposition of sediments in a fluvial channel by migration of 2D dunes. Medium size deformations in the lower part of the section suggest the possible influence of small scale slumps occurring shortly after the deposition of sediments. Small scale deformations which have disturbed the primary structure of deposits, found in the package 1a most likely have been formed due to vertical shear from escaping pore water [3].

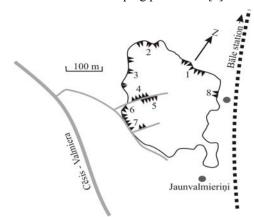


Fig. 4. Location of analysed outcrops in the Bāle sand pit, sector 1; 1-8 wall numbers [10].

Package 2 is composed of fine to coarse-grained sand material. In places this unit starts from the water level in the pit where the deformed unit is not present or lies deeper under the water level. It is composed of fine to medium-grained, in places coarse-grained sandstones with mostly planar cross-stratified, but in wall 5 and 7 (Fig.5) trough cross-stratified structure. Thickness of individual cross-beds vary from some centimeters to about 0.7-0.8 m.

Interpretation

Trough and planar cross-stratified beds suggest deposition of sediments in a fluvial channel by migration of 2D and 3D dunes [5].

Package 3 is characterized by poorly sorted, fine to coarsegrained sandstones with mica drapes and clay clasts. The majority of succession is medium to coarse-grained sandstones with thickness of individual cross-beds 0.2-0.3 m with exception in the wall No 4 (Fig. 5), where the thickness of individual beds reaches 0.8 m. Sandstones are usually trough cross-stratified, in places with small scale deformations.

Interpretation

Dominant trough cross-stratified structures indicate that the sediments were deposited in fluvial settings by migration of 3D dunes. Presence of mica drapes suggests the influence of tidal processes on sedimentation [3]. Small-scale deformations most likely have been formed due to vertical shear from escaping pore water.

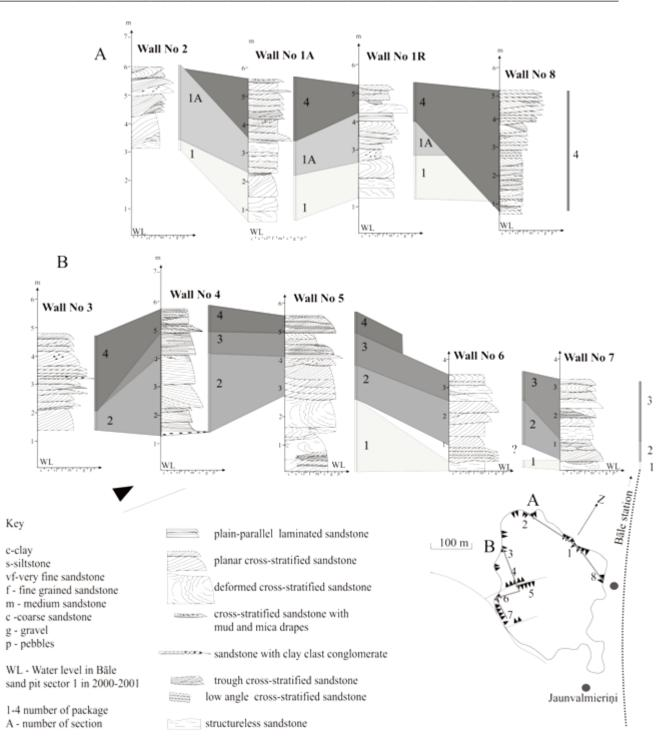


Fig. 5. Sedimentary logs of quartzose sandstones outcropping in the walls of the Bāle sand pit sector 1.

Package 4 is composed of fine to medium-grained sandstones with thickness of individual cross-beds 0.1-0.2 m. Sandstones are mostly through cross-stratified. Quartz pebbles and clay clast conglomerate are common in this part of geological section. In places small-scale deformation occurs. In general the thickness of individual cross-beds becomes smaller upwards.

Interpretation

Trough cross-stratification, rather small thickness of individual cross-beds and presence of quartz pebbles suggest deposition of this sandstone by migration of 3D dunes in a fluvial channel [3]. Decrease of thickness of cross-beds upwards indicates that channels gradually became shallower.

A significant characteristic in this site is that the sand material is poorly-sorted in the lowermost and in the uppermost parts of the section. The sandstones from the middle part of the section in most places are rather well sorted. Measurements of the dip of the cross strata clearly show deposition of sediments in south and south-west directed palaeocurrents. Results of measurements mostly vary between 165 and 195° in the walls No 3 and 8, 165-225° in the wall 7 and 195-255° in the walls No 1-2 and 4-6.

<u>Bāle sand pit sector 2</u>

In Bale sand pit sector 2, which is situated few kilometers towards north from the sector 1, light gray, almost snowwhite, mostly fine and medium-grained sandstones are exposed. In this location deposits quite often contain coarse grained sandy material and gravel, but in rare cases also quartz pebbles, and that is similar to deposits occurring in the Bale 1 sand pit. Grain-size analysis shows that fractions of 0.125-0.63 mm make 91% of the total mass of the deposits of the Sietini Fm in the Bale II pit. The sandstone is moderately sorted, with the sorting degree of 0.61 [9]. However, sorting changes from very good to poor, and also in pit walls it is seen that rather homogenous, well-sorted sandstone alternates with poorlysorted sandy material with large amount of gravel admixture [6]. In previous studies by K. Tovmasjana and others four packages of deposits have been divided in the northern wall of the pit [6]. The packages are overlaying each other and dipping slightly towards the south.

Package 1 consists of thin 15-20 cm cross-stratified sandstone beds, where the sand material is fine to coarse grained and poorly sorted. The measurements of the dip of the

cross strata show mostly southwestern and western palaecurrent direction (230-282°).

Interpretation

The dominance of relatively thin trough cross-stratified sandstone and the composition of the deposits indicate sedimentation due to migration of 3-D dunes from traction currents [6].

Package 2 which is deposited next is slightly thinner and consists of thicker cross-stratified sets. In this unit mud clasts and quartz gravel and pebble-size grains are common. The measurements of the dip of the cross strata show deposition with palaeocurrents flowing towards south and south-west $(170-210^{\circ})$.

Interpretation

Poorly sorted texture of the deposits and the abundance of mud clasts and pebble-size quartz grains indicate deposition in fluvial channels [6].

Package 3 overlays the previous described, consists of superimposed cross-stratified units with gently inclined master bedding surfaces. The deformations are present in this unit. The palaeocurrent directions are towards the south and southeast $(160-201^{\circ})$.

Interpretation

The overall inclined master bedding surfaces with superimposed relatively thick cross-stratified units indicate deposition by migration of bars in fluvial channels [6].

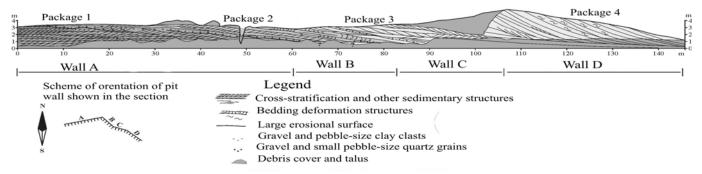


Fig. 6. Composition and structure of quartz sands in Bale sand pit sector 2 [6].

Package 4 is characterized by about 75 m of slightly inclined sandstone bodies, the architecture of which significantly varies laterally. The cross-beds become thicker in downcurrent direction. Upcurrent deposits consist of crossstratified sandstones with slightly dipping master bedding, but downcurrent (more towards south) deposits are characterized by steeply dipping master bedding surfaces. Deformations are abundant especially in the steeply dipping deposits.

Sandstone packages are not only inclined in southwards (basinwards) direction, but also have erosional boundaries.

Interpretation

The composition of the deposits, the inclined master bedding surfaces and the dip of cross-beds indicate deposition of this package in migrating bars of the fluvial channels [6].

A. Depositional environment of the Sietiņi Formation

According to the interpretations of P. Plink-Björklund and A. Pontén [3] the lower, sandy, rather coarse-grained part of the Sietiņi Fm corresponds to maximum progradation of the Middle Devonian delta system with a large area of tidally reworked facies. They suggest [3] that in the Gauja time sediments were deposited in tide-influenced delta environment and the lower part of the Sietiņi Fm consists of sub-tidal bars overlain by tide influenced channels, and fine to coarsegrained quartz sands of the Sietiņi Fm were deposited on the delta plain.

Data from the Bāle sand pit sector 1 shows quartz sand deposition by the migration of 2D and 3D dunes in fluvial channels. Rather coarse material and quartz pebbles in sediments indicate high current velocity during deposition. Small to medium scale deformations found in deposits could

be formed because of the small-scale slump processes, but in most cases small-scale deformed cross-stratified units have been most likely deposited by traction currents and deformed by vertical shear from escaping pore water. Data about the shape of sand bodies and internal structure from Bāle sand pit sector 2 [6] suggest the deposition of quartz sands in fluvial channel and also shows deposition as prograding bar.

P. Plink-Björklund and A. Pontén [3] suggest that there was a very shallow water depth offshore from the delta at that time. Direct signs of tidal influence during formation of Sietiņi Fm quartz sand deposits in Bāle 1 and Bāle 2 sand pits are rarely found. However, presence of mica drapes in sediments (in Bāle sand pit sector 1 package 3) and coarser material on the top of stratified bodies may indicate the influence of the tides.

Measurements of cross-stratification show deposition of quartz sands in palaeocurrents flowing mostly towards the south and southwest, which confirms the data of previous workers [1; 3].

The new data obtained during fieldwork in the Bāle sand pits confirms the development of the delta plain during the beginning of deposition of the Gauja RS as suggested earlier by P. Plink-Björklund and A. Pontén [3; 4], however, according to our data the influence of tidal processes on sedimentation for this time seems to be insignificant.

IV. CONCLUSIONS

Quartz sand deposits of the Devonian Gauja RS, Sietiņi Fm are similar by their dominant bed architecture, textures and structures, which eases their extraction and use. However, sand material is poorly sorted in many places, and it decreases the quality of it as a commercial mineral.

The Sieti, Fm is dominated by fine to coarse-grained planar cross-stratified and trough cross-stratified units with quartz pebbles and clay clasts suggesting the deposition of sands in traction currents in fluvial channels.

Trough cross-stratified beds with mica drapes in the package No 3 in Bāle sand pit sector 1 most likely indicates the influence of the tides during some periods of deposition, however, it was not significant.

Composition, sedimentary structures and bed architecture together with the lack of reliable evidence of the significant tidal influence supports the previous interpretations by P. Plink-Björklund and Anna Pontén about the deposition of quartz sands in distributary channels [3; 4; 6].

The information about the sedimentary environment of quartz sands helps predicting the distribution and structure of commercially useful sand bodies more precisely.

References

- [1] **Kurshs, V**. Devonian terrigenous deposition in the Main Devonian field. Riga, Zinatne, (in Russian), 1992.
- [2] **Kurshs, V.** Lithology and mineral deposits of the clastic Devonian sequence of the Main Field, Riga, Zinatne, (in Russian), 1975.
- [3] Pontén, A., Plink-Björklund, P. Depositional environments in an extensive tide – influenced delta plain, Devonian Baltic Basin. *Sedimentology*, 2007, N 54, p. 969-1006. http://dx.doi.org/10.1111/j.1365-3091.2007.00869.x
- [4] Pontén, A., Plink-Björklund, P. Regressive to transgressive transits reflected in tidal bars, Middle Devonian Baltic Basin. Sedimentary Geology, 2009, N 218, p. 48-60. http://dx.doi.org/10.1016/j.sedgeo.2009.04.003
- [5] Stinkule, A., Stinkulis, G. Quartz sands. In: Mineral resources of Latvia, Riga, University of Latvia (in Latvian), 2013. p. 46-56.
- [6] Tovmasjana, K., Stinkulis, G., Karušs, J., Sandstones of the Devonian Sietiņi Formation and their sedimentary environment in the Bāle II sand pit. *The Eighth Baltic Stratigraphical Conference – Post-conference Field Excursion Guidebook*, University of Latvia, Riga, 2011. p. 33-36.
- [7] Kleesment, A., Mark-Kurik, E. Devonian. In: Geology and mineral resources of Estonia. Estonian Academy Publishers, Tallinn, 1997. p. 107-123.
- [8] Lukševičs, E., Stinkulis, G., Mūrnieks, A., Popovs, K. Geological evolution of the Baltic Artesian Basin. *In: Higlights of groundwater research in Baltic Artesian Basin*, Rīga, University of Latvia, 2012, p. 7-52.
- [9] McManus, J. Grain size determination and interpretation. In: Techniques in Sedimentology, Blackwell Science, Oxford, 1988. p. 63-85.
- [10] Tovmasjana, K., Sietiņu svītas smilšakmeņu tekstūras un veidošanās apstākļi Bāles karjerā. Master thesis: Riga, University of Latvia.

Daiga Blāķe received a Master's degree in Geology from the University of Latvia, the Faculty of Geography and Earth Sciences in 2009. Currently she is a doctoral student at the University of Latvia, the Faculty of Geography and Earth Sciences. Her current studies are devoted to Middle to Upper Devonian clastic deposits and their sedimentary environment. Faculty of Geography and Earth Sciences, University of Latvia Address: Alberta Street 10, LV-1010, Riga, Latvia Telephone: 67332704; fax 67332704; E-mail:<u>daiga.blake@gmail.com</u>

Kristīne Tovmasjana received a Doctoral Degree in Geology from the University of Latvia, the Faculty of Geography and Earth Sciences in 2013. She currently works as a Program Specialist for UNESCO in Paris. Address: Place de Fontenoy 75352, Paris, 07SP, France Telephone: +33 (0) 1 45 68 40 88; E-mail: <u>k.tovmasyan@unesco.org</u>

Girts Stinkulis received a Doctoral degree in Geology from the University of Latvia, the Faculty of Geography and Earth Sciences in 1998. Since 2008 he is an Associated Professor at the University of Latvia, the Faculty of Geography and Earth Sciences. His scientific studies are focused on carbonate and siliciclastic sedimentology, as well as distribution and origin of useful minerals of Latvia. Faculty of Geography and Earth Sciences, University of Latvia Address: Alberta Street 10, LV-1010, Riga, Latvia Telephone: 67333071; fax 67332704; E-mail:<u>Girts.Stinkulis@lu.lv</u> Faculty of Geography and Earth Sciences, University of Latvia Address: Alberta Street 10, LV-1010, Riga, Latvia Telephone: 67332704; fax 67332704; E-mail: <u>Girts.Stinkulis@lu.lv</u>

Daiga Blāķe, Kristīne Tovmasjana, Ģirts Stinkulis. Latvijas devona kvarca smilšu veidošanās apstākļi

Šajā rakstā apkopota informācija no iepriekšējiem pētījumiem, kas īsi aplūko devona kvarca smilšaino nogulumu veidošanās apstākļus, kā arī izklāstīti jauni dati, kas iegūti lauka pētījumos Bāle 1 un Bāle 2 smilšu atradnēs. Devona kvarca smiltsieži Latvijā (arī DA Igaunijā un R Krievijā) ir sastopami vidusdevona Gaujas reģionālā stāva Sietiņu svītā. Pašlaik kvarca smiltis tiek iegūtas Bāle 2 atradnē. Derīgo slāņkopu veido smalk- līdz rupjgraudaini balti līdz gaiši pelēki smilšakmeņi, kas vietām satur māla saveltņus un kvarca oļus. Materiāls ir vidēji līdz vāji šķirots. Kvarca saturs smilšakmeņos sasniedz līdz 97% un kaitīgais Fe₂O₃ piemaisījums sastāda 0,16-0,17%.

Pētījuma mērķis bija interpretēt devona kvarca smilšakmeņu veidošanās apstākļus, kā arī apkopot iepriekšējos datus par šo nogulumu sastāvu, uzbūvi un veidošanos. Pētījuma laikā tika apkopota pieejamā literatūra un iepriekšējie pētījumi par Sietiņu svītas kvarca smilšu sastāvu, uzbūvi un sedimentācijas tekstūrām, kā arī tika veikti lauka pētījumi karjeros Bāle 1 un Bāle 2.

2013 / 29

Noskaidrots, ka kvarca smilšu iegulām ir relatīvi vienkārša uzbūve, kas atvieglo to ieguvi, tomēr smilšu kvalitāti samazina to samērā vājā šķirotība un kaitīgo minerālu piejaukums. Slāņkopas pētījumi Bāles kvarca smilšu atradnes 1. un 2. sektorā norāda uz smilšu izgulsnēšanos deltas kanālos un sērēs ar nelielu plūdmaiņu ietekmi uz sedimentāciju. Māla saveltņu un kvarca oļu klātbūtne Sietiņu svītas nogulumos norāda uz ievērojamu fluviālu apstākļu ietekmi kvarca smilšu izgulsnēšanās laikā, savukārt, nepārprotamu un skaidru plūdmaiņu tekstūru trūkums (dažviet gan novērotas vizlas kārtiņas uz slīpslāņojuma) Sietiņu svītas nogulumos pētītajā teritorijā liecina, ka šie apstākļi nav bijuši dominējošie. Precīza sedimentoloģisko datu interpretācija ir svarīga derīgās slāņķopas kvalitātes un izplatības prognozēšanā kvarca smilšu ieguves nolūkos.

Дайга Блаке, Кристине Товмасян, Гиртс Стинкулис. Условия образования девонских кварцевых песков Латвии.

Целью статьи является интерпретация условий образования девонских кварцевых песков, а также обобщение материалов предыдущих исследований этих отложений.

Кварцевые пески девонского возраста в Латвии, а также на ЮВ Эстонии и северо-западе России встречаются в сиетиньской свите (средний девон, гауйский региональный ярус). В настоящее время кварцевые пески добывают в месторождении Бале 2. Полезную толщу образуют тонко-грубозернистые, белые до светлосерых песчаники, местами содержащие катуны глины и гальку кварца. Материал является от средне до плохо сортированного. Содержание кварца в песчаниках 97% и вредная примесь Fe₂O₃ образует 0,16-0,17%.

Седиментологические исследования песчаной толщи в секторе 1 и 2 месторождения Бале показывают сравнительно простое строение залежей кварцевых песков, облегчающее их добычу, но качество песка ухудшает низкая степень сортированности и примесь тяжелых минералов. Исследование строения толщи указывает на образование песчаной толщи в дельтовых каналах и барах с небольшим влиянием приливно-отливных процессов. Катуны глины и галька кварца в отложениях сиетиньской свиты указывают на существенную роль флювиальных процессов во время осадконакопления, и отсутствие ясных признаков приливно-отливных текстур (хотя местами встречаются прослойки слюды на косых слойках), что свидетельствует о том, что приливно-отливные процессы не являлись доминирующими на исследованной территории.

Точная интерпретация седиментологических данных важна для прогнозирования качества и закономерностей распространения полезной толщи с целью добычи кварцевых песков.